# Multi-isotopic regional-scale screening on drinking groundwater in Lombardy Region (Italy)

## Screening multi-isotopico a scala regionale sulle acque sotterranee ad uso potabile in Lombardia (Italia)

Sbarbati C, Gorla M, Lacchini A, Cristaldi A, Lo Monaco D, Marinelli V, Righetti C, Simonetti R, Petitta M, Aravena R

Riassunto: Le acque sotterranee rappresentano la principale e più sicura fonte di acqua utilizzata a scopo potabile, in numerose comunità urbane e rurali in tutto il mondo. Una profonda conoscenza dei sistemi acquiferi in termini di qualità, vulnerabilità e rinnovabilità è fondamentale per preservare le risorse idriche sotterranee. Grazie al contributo dei diversi membri della Water Alliance in sinergia con l'Università "Sapienza", nel mese di novembre 2019 è stata realizzata un'analisi multi-isotopica a scala regionale sulle acque utilizzate a scopo idropotabile in un'ampia area della Lombardia. Lo studio è stato realizzato per migliorare la conoscenza dei meccanismi di ricarica, l'età relativa delle acque sotterranee e l'impatto delle attività antropiche sulla qualità delle acque. Tutti i membri della Water Alliance hanno selezionato

pozzi e sorgenti, per un totale di 121 campioni, intercettanti i diversi livelli acquiferi distribuiti da nord a sud. Le analisi degli isotopi stabili delle acque sotterranee sono state eseguite su tutti i punti di monitoraggio; il trizio, gli isotopi dei nitrati (<sup>15</sup>N e <sup>18</sup>O), gli isotopi dei solfati (34S e 18O) e il 13C nel carbonio inorganico disciolto (DIC), sono stati analizzati in pozzi di monitoraggio selezionati sulla base sia di dati pregressi, sia dei risultati delle analisi chimiche. I risultati hanno confermato il ruolo chiave dell'approccio multi-isotopico nella definizione di processi di ricarica, età relativa delle acque e origine dei contaminanti, approccio che offre uno strumento utile per individuare locali criticità, che potranno essere più approfonditamente investigate da ogni gestore.

Keywords: multi-isotopic approach, water utilities, Water Alliance, groundwater resources, Lombardy Region.

Parole chiave: approccio multi-isotopico, gestori servizi idrici, Water Alliance, risorse idriche sotterranee, Regione Lombardia.

SBARBATI C. LACCHINI A., MARINELLI V., PETITTA M. Department of Earth Sciences, Sapienza University, Rome, Italy. chiara.sbarbati@uniroma1.it

GORLA M., CRISTALDI A., LO MONACO D., RIGHETTI C., SIMONETTI R. Gruppo CAP

ARAVENA R. University of Waterloo, Earth and Environmental Department, ON, Canada

Ricevuto/Received: 01 March 2021 - Accettato/Accepted: 25 March 2021 Pubblicato online/Published online: 30 March 2021

This is an open access article under the CC BY-NC-ND license: http://creativecommons.org/licenses/by-nc-nd/4.0/

© Associazione Acque Sotterranee 2021

Acque Sotterranee - Italian Journal of Groundwater (2021) - AS36 - 501: 23 - 33

Abstract: Groundwater is the main and safest source of water used for drinking purposes in many urban and rural communities worldwide. A deep knowledge of aquifer systems in terms of quality, vulnerability and renewability is fundamental to preserving groundwater resources. Thanks to contributions by different members of Water Alliance in synergy with Sapienza University, during November 2019 a multiisotopic regional scale analysis was carried out on groundwater tapped for drinking purposes in a wide area of the Lombardy Region. The study aimed to improve knowledge of recharge mechanisms, the groundwater's relative age, and the impact of human activities on groundwater quality. Each Water Alliance supplier selected some wells and springs drawing water from different aquifer groups and distributed from north to south, for a total of 121 samples. Groundwater stable isotope analyses were performed on all the monitoring points, while tritium, nitrogen isotopes  $(^{15}N \text{ and } ^{18}O \text{ in nitrates})$ , sulphate isotopes  $(^{34}S \text{ and } ^{18}O)$  and  $^{13}C$ isotope in Dissolved Inorganic Carbon (DIC) were analysed in selected monitoring wells based on previous data and major ion concentration results. The results confirm the key role of a multi-isotopic approach in defining aquifer recharge processes, relative groundwater age and the origin of pollutants, offering a useful tool to highlight local issues which could be investigated in depth by each water supplier.



### Introduction

Groundwater is a valuable strategic reserve, and in the last decades a growing interest was placed on this resource, in terms of both quantity and quality, considering the uncertainty posed by climate change regarding its availability. In developed countries, urban environments and densely populated areas represent complex systems (Grönwall and Oduro-Kwarteng 2018), where the water demand is ever increasing for both drinking purposes and human activities. A sustainable (i.e. adjustment of withdrawals to recharge) exploitation of aquifers (Veléz-Nicolés et al. 2020) involves a deep knowledge of groundwater bodies and a clear vision of recharge mechanisms.

Isotope approach was demonstrated very useful in recent literature for solving different problems; in this framework a multi-isotopic study was carried out in a portion of Lombardy, to better understand, aquifer recharge mechanisms, relative groundwater age, origin of contamination and contribution from deep fluids or from surface water.

Oxygen and hydrogen isotopes are ideal tracers of water origin and movement because they are integral constituents of water molecules (Kendall et al., 1998). They can be used to determine the contributions of precipitation or evaporation processes because the rain or snowmelt and vapour are often isotopically different from the water already present in the catchment (Kendall et al. 1998; Longinelli and Selmo 2003, Guffanti et al. 2010; Lucianetti et al. 2020),; in addition they can represent a necessary tool for the interpretation of groundwater-surface water interaction (Petitta et al. 2010; Tallini et al. 2014; Marchina et al. 2015) and of salinization processes (Sbarbati et al. 2015).

In addition to the <sup>18</sup>O and <sup>2</sup>H isotopic analyses, tritium measurements in hydrological studies, give information on the transit or turnover time of water within a system (Clark and Fritz 1997; Mook and de Vries 2001; Stonestrom et al. 2013). After the thermonuclear bomb testing (1963), tritium concentration in atmosphere and in rainwater increased significantly; the concentration values of this isotope are therefore used to check the age of groundwater in aquifers and to understand the local water cycle (Hohener and Aelion, 2010).

To shed more light on aquifer feeding, in this study  $\delta^{13}$ C in Dissolved Inorganic Carbon (DIC) were analysed. As known in literature, the carbon isotope content in DIC is controlled by the isotopic composition of soil CO<sub>2</sub> in the recharge areas and by dissolution of carbonates in the unsaturated and saturated zone along the groundwater flow system in an aquifer (Clark and Fritz 1997). Another factor that also controls the concentration of bicarbonate in groundwater is recharge due to the excess of irrigation water in agriculture areas, or input from septic systems in rural areas, a factor which could be relevant in the studied area.

In order to assess the impact of human activities and the possible contribution of deep fluids, analyses on  $^{15}N$ ,  $^{18}O$  in dissolved nitrate and  $^{34}S$ ,  $^{18}O$  in dissolved sulphate were carried out.

In fact, the isotope composition of the NO3<sup>-</sup> is controlled

by the isotopic composition of the sources (fertilizers, manure, soils) and by transformation processes such as nitrification, denitrification (Aravena and Robertson 1998; Di Lorenzo et al. 2012; Sacchi et al. 2013, Caschetto et al. 2018; Sbarbati et al. 2018). On the other hand, sulphate in groundwater mainly originates from the atmosphere, the pedosphere, the lithosphere, and anthropogenic sources of pollution which can enter the aquifer through infiltration and recharge processes, and as a result of the water-rock interaction (Otero and Soler 2002). Each source and each process, such as sulphur oxidation or sulphate reduction, has its own sulphur and oxygen isotope fingerprint.

Investigations were developed under a research collaboration between "Water Alliance" and Sapienza University of Rome. Water Alliance represents a group of water utilities belonging to eight Lombardy's provinces: Gruppo CAP (Milan Province), BrianzAcque (Monza/Brianza Province), Lario Reti Holding (Lecco Province), SECAM (Sondrio Province), Uniacque (Bergamo Province), Padania Acque (Cremona Province), Società Acqua Lodigiana (Lodi Province) and Pavia Acque (Pavia Province).

The main novelty of this research is related to the extensive application of multi-isotopic approach to such a wide hydrogeological basin, both in terms of drinking withdrawals and of served people, becoming significantly representative also at national and European levels.

#### **Data and methods**

#### Site description

The investigated area is located in Northern Italy, specifically in a portion of Lombardy including, from North to South, eight provinces: Sondrio, Lecco, Bergamo, Monza/ Brianza, Milano, Pavia, Lodi and Cremona (Fig.1).

The simplified hydrogeological setting, according to the classification defined by the Regione Lombardia administration and ARPA (Regional Agency for Environmental Protection), is summarized below.

In the Po Plain area including Milan, Monza Brianza, Pavia, Lodi and Cremona Provinces, four main depositional sequences corresponding to different aquifer groups have been recognized (Pilla et al. 2005; Regione Lombardia and ENI 2002). The shallow aquifer named *Aquifer Group A* has a thickness ranging between 20 m and 100 m and consists mainly of gravel with a sandy matrix. The sequence was developed during the Middle-Late Pleistocene and consists of proximal braid-plain deposits composed by coarse and poorly sorted gravels (Garzanti et al. 2011; Scardia et al. 2012). The Aquifer Group A is also identifiable in the northern sector of the Plain near the river valley areas.

Under the shallow aquifer A, the Aquifer Group B was identified. It is represented by sands and sandy gravels with a thickness between 50 m and 150 m (Regione Lombardia and ENI 2002). The lower portion of the aquifer consists of clay and silt layers, and locally of conglomeratic units (locally known as Ceppo). This second sequence developed during Middle and Lower Pleistocene and directly outcrops in moraine hills area.

#### Legend

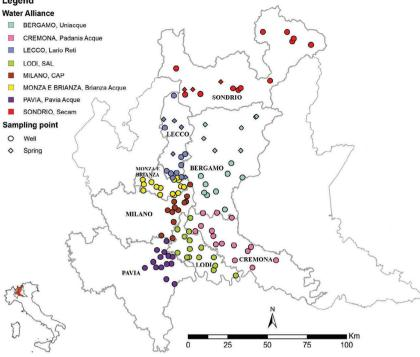


Fig. 1 - Study area and sampling point locations with province borders. Fig. 1 - Area di studio, ubicazione dei punti di

campionamento e confini provinciali.

The Aquifer Group C consists of sandy lenses within clay and silt units representing the lower Pliocene continentalmarine facies. This sequence mainly consists in meandering river plain deposits fed from the Western and Central Alps (Muttoni et al. 2003; Garzanti et al. 2011).

The deeper Aquifer Group D is represented by a Coarsening Upward sequence characterized by silty-clay and silt deposits interbedded with sand and gravels tiny layers in the upper part of the sequence. The multi-layer aquifer sequence ends with Pliocene continental-marine deposits (Regione Lombardia and ENI, 2002).

This simplified aquifer partitioning within the study area is well defined in the Po Plain sector, where most of the investigated provinces are located; as regards the Sondrio and Lecco Provinces, located in the northern sector of the area, the locally different hydrogeological setting is summarized below.

The main aquifer of Sondrio Province is known as Fondovalle Valtellina Aquifer (ARPA Lombardia 2014). This aquifer has a variable thickness (up to 100 m) due to the irregular shape of the underlying silty-sand and loam deposits; it is formed mainly by coarse alluvial sediments and represents one of the most relevant aquifers of the Province.

In Lecco Province, the most relevant water resources are located in the southern area and are hosted in sand and gravel alluvial deposits. These aquifers are mainly fed by meteoric recharge and are in direct connection with aquifer hosted in Ceppo formation (ARPA Lombardia 2013).

Most of the collected groundwater pertains to the above described aquifers, other than spring water samples located in Sondrio, Lecco and northern area of Bergamo Districts: their origins are more related to carbonate and metamorphic domains (ARPA Lombardia 2013, 2014).

#### Sampling survey and laboratory analyses

A groundwater sampling survey was performed in November 2019 by water utilities of the Water Alliance in cooperation with hydrogeology laboratory of Sapienza University. Each of Water Alliance partner collected, for quality and isotopes investigation, an average of 15 water samples from wells and springs tapped for drinking purposes, for a total amount of 121 samples (see Fig.1 for sampling location). Each water supplier, where possible, collected groundwater samples from wells catching different aquifer groups. Due to the complexity and variety of layers screened in water wells, only a grouped classification was possible for identifying the tapped aquifers. According to Regione Lombardia and ARPA aquifer classification, groundwater samples were grouped in: shallow (sampled in A+B aquifer group), deep (sampled in C+D aquifer group), mixed (sampled in B+C or C+D) and spring.

Samples were stored in boxes at 4°C, and immediately transported in the 8 water utilities laboratories to determine ions concentrations, necessary to assess groundwater geochemistry and to select water samples for different isotopes analyses.

Groundwater stable isotopes analyses were performed on the entire dataset (121 samples) and carried out in the Isotopes Laboratory of the University of Parma. Oxygen isotopic composition was measured by means of the water-CO<sub>2</sub> equilibration technique suggested by Epstein and Mayeda (1953), either by manual preparation of the samples or by the Finnigan GLF 1086 automatic equilibration device (Longinelli and Selmo 2003). The hydrogen measurements were carried out reducing the water sample to hydrogen by passage over hot zinc at about 520°C according to the

Acque Sotterranee - Italian Journal of Groundwater (2021) - AS36 - 501: 23 - 33

25

procedure described by Coleman et al. (1982). The obtained isotopic compositions were reported in terms of  $\delta$  units (% deviation of the isotope ratio from the international standard V-SMOW); the analytical error was ±0.1% and ±1%, respectively for  $\delta^{18}$ O and  $\delta^{2}$ H (Longinelli and Selmo 2003).

Tritium (<sup>3</sup>H),  $\delta^{15}$ N and  $\delta^{18}$ O in nitrate,  $\delta^{34}$ S and  $\delta^{18}$ O in sulphate and  $\delta^{13}$ C in DIC isotopes analyses were carried out in the Environmental Isotopes Laboratory of University of Waterloo (ON, Canada).

Tritium unit determination in groundwater samples were performed on 115 samples by electrolytic enrichment through a LKB Wallac 1220 Quantulus liquid scintillation counter. Three different backgrounds were used for each batch of samples and <sup>3</sup>H results were reported in the tritium units (T.U.), with standard deviation ( $\pm 1\sigma$ ) of  $\pm 0.8$  T.U.

Nitrate isotopes were analysed using the silver nitrate (AgNO<sub>3</sub>) method (Silva et al. 2000). Nitrogen gas for  $\delta^{15}$ N analysis was produced by combustion in the presence of CuO, Cu, and CaO; for  $\delta^{18}$ O analysis, nitrate oxygen was converted to CO<sub>2</sub> by combusting AgNO<sub>3</sub> with excess graphite.  $\delta^{15}$ N and  $\delta^{18}$ O were analysed using a VG-Micromass spectrometer and a VG Prism Micromass spectrometer respectively, with an accuracy of ± 0,5‰ for both the isotopes Based on the minimum concentration of 2 mg N - NO<sub>3</sub><sup>-</sup> necessary to perform the analyses, a total of 45 groundwater samples have been selected for  $\delta^{15}$ N and  $\delta^{18}$ O determination in nitrate.

The <sup>34</sup>S analyses were carried out by a RoboPrep-CN Europa Tracemass IRMS (Europa Scientific Limited, UK) and the <sup>18</sup>O analyses were carried out on an EA-IsoPrime IRMS (Micromass Inc., UK). The accuracies for the  $\delta^{34}$ S and  $\delta^{18}$ O analyses in sulphate are ±0.3‰ and ±0.5‰, respectively. As for nitrate, based on sulphate concentration detected in groundwater a total of 52 samples were selected for isotopes analyses.

Finally, the  $\delta^{13}$ C analyses on DIC were determined using a GC-C-IRMS system with a CARBONPLT column (0.32 mm internal diameter, 30 m length, 3 lm stationary phase) with an analytical precision of  $\pm 0.2\%$ . Analyses of  $\delta^{13}$ C in DIC were performed on 60 water samples.

#### **Results and discussion**

#### Water chemistry

The selected monitoring points (wells and springs) are characterized by variable major ions concentrations with electrical conductivity values increasing from north to south and ranging between 56  $\mu$ S/cm, recorded in a spring located in Sondrio Province, and 1290  $\mu$ S/cm, detected in a well in Pavia Province (see Fig. 1 for provinces locations). The variability in major ions contents is not reflected in hydro-geochemical feature, which is dominated by calciumbicarbonate equilibrium as highlighted in Chebotarev diagram (Fig. 2). In fact, this facies characterizes groundwater hydrochemistry in the studied area with a slight trend toward alkaline elements. Specifically, these outliers are represented by two springs and 4 pumping wells; the alkaline component is evident in a water well located in Lecco Province (light blue triangle in Fig. 2).

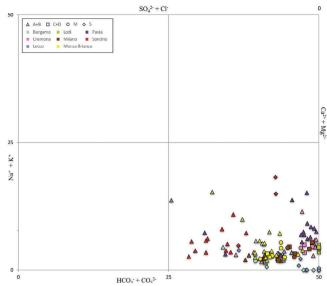


Fig. 2 - Chebotarev's classification diagram for 121 water samples (November 2019 sampling survey); different colours represent provinces; symbols identify different aquifer groups (triangle: shallow aquifer (A+B); square: deeper aquifer (C+D); circle: mixed aquifer; diamond: spring).

The hydro-geochemical features of the system confirm the results obtained in previous studies carried out in the same areas (Gorla 2018, Petitta 2018).

#### Isotope results and aquifer recharge mechanisms

A multi-isotope approach was adopted for this study to obtain a better understanding of aquifer recharge mechanisms, groundwater relative age and flowpath ( $^{18}O$ ,  $^{2}H$  and  $^{3}H$  in tapped water,  $^{13}C$  of DIC).

Stable isotopes data collected in 121 monitoring points show a wide variability with  $\delta^{18}$ O values ranging between -13,2% and -7,8% and  $\delta^2$ H from -94,7% to -50,2%. These values, as shown in Figure 3, are comparable with those calculated for Northern Italy by Longinelli and Selmo (2003), with data collected during a regional-scale preliminary sampling survey performed in 2017 (Gorla et al. 2018; Petitta 2018) and with isotope composition of groundwater and rainwater measured at local level (Guffanti et al. 2010; Giustini et al. 2016; Rotiroti et al. 2019). In the same graph are also plotted rain isotope values (Longinelli and Selmo 2003) from three meteorological stations located in Milan (122 m a.s.l.), Sarnico (197 m a.s.l.) and Passo Presolana (1290 m a.s.l.). Comparing isotope results in collected groundwater and in reference rainwater, a clear contribution on aquifer recharge from high-altitude areas is evident. In fact, all the analysed samples have depleted isotope values, if compared with rain waters collected in the Plain area (Milan and Sarnico stations), showing instead isotopic signal comparable with Passo Presolana station located in the Prealpi Bergamasche Ridge. The calculated elevation gradient value for this area is -0.10%/100 m (Longinelli and Selmo 2003).

Fig. 2 - Diagramma di classificazione di Chebotarev per i 121 campioni d'acqua (campagna di campionamento di Novembre 2019); i differenti colori rappresentano le province; i simboli identificano i diversi gruppi acquiferi (triangolo: acquifero superficiale (A+B); quadrato: acquifero profondo (C+D); cerchio: acquifero misto; rombo: sorgente).

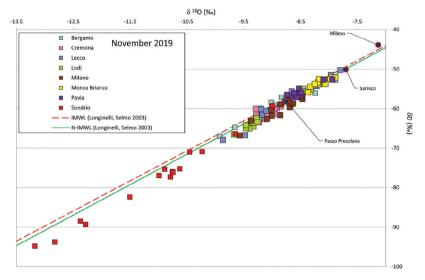


Fig. 3 -  $\delta^{18}$ O versus  $\delta$ D from 121 water samples compared with IMWL (Italy Meteoric Water Line, dashed red line) and N-IMWL (Northern - Italy Meteoric Water Line, green line) from Longinelli and Selmo 2003; blue dots represent reference rain water (Longinelli and Selmo 2003).

Fig. 3 -  $\delta^{18}$ O versus  $\delta$ D per i 121 campioni di acqua confrontati con IMWL (Retta Meteorica per l'Italia, linea rossa tratteggiata) e N-IMWL (Retta Meteorica per il Nord Italia, linea verde) da Longinelli e Selmo 2003; i pallini blu rappresentano le piogge di riferimento (Longinelli e Selmo 2003).

Three groups having different isotope signals were found in the groundwater samples. The first group of waters, which includes all the sample collected in Sondrio Province, shows the more depleted  $\delta^{18}$ O (less than -10.0%) and  $\delta^2$ H values (less than -70.0%), indicating the clear influence of recharge from high-altitude areas. The second group of samples is characterized by the most enriched values with isotopic signal falling between the rain collected at Sarnico and Passo Presolana stations. This group is representative of the tapped water collected in Monza Brianza and Pavia Provinces, and the values suggest the influence of both local meteoric recharge and surface water infiltration occurrence on isotopic signal. The third group shows  $\delta^{18}$ O values ranging between -8.9% and -10.0% and includes most of the samples collected in the Lombardy Plain area, specifically in the Provinces of Lodi, Cremona, Milan and Lecco.

Additional information about aquifer recharge mechanisms on a regional scale can be inferred analysing  $\delta^{18}$ O distribution in the investigated area (Fig. 4). As mentioned before, the northern sector shows the most depleted isotopic signal, which testifies that recharge water comes from high altitude areas both in liquid and solid phases. Moving southwards, the aquifer underlying Monza Brianza and the southern areas of Lecco and Bergamo Provinces is characterized, on the contrary, by the most enriched values, with  $\delta^{18}$ O values generally higher than -8.5‰. This evidence points out the key role of local rainfall on aquifer recharge in this portion of the Lombardy Region. Groundwater sampled in wells located in Milan, Pavia, Lodi and Cremona appear again generally more depleted, establishing that the aquifer recharge areas are located at higher elevations.

Furthermore, the good match with the results obtained in the preliminary regional sampling survey carried out during November 2018 (Gorla et al. 2018; Petitta 2018), allowed to assess that the aquifers are recharged regularly (i.e. without variations over time), since there are no isotopic drifts that could suggest variations in feeding mechanism.

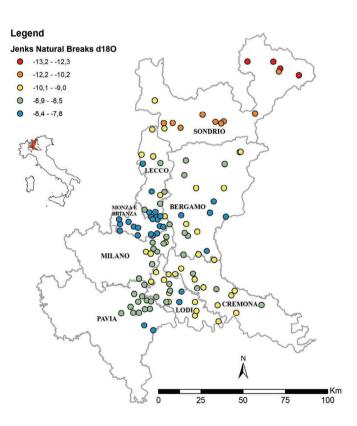


Fig. 4 -  $\delta^{18}$ 0 value distribution in the investigated area; values are ranked in 5 representative classes.

Fig. 4 - Distribuzione dei valori di  $\delta^{18}O$ nell'area di indagine; i valori sono distinti in 5 classi rappresentative.

27

Acque Sotterranee - Italian Journal of Groundwater (2021) - AS36 - 501: 23 - 33

Tritium Unit (T.U.) distribution across Lombardy is shown in Figure 5: concentrations vary from minimum values lower than 0.8 T.U., corresponding to the detection limits, to maximum values of 6 T.U.

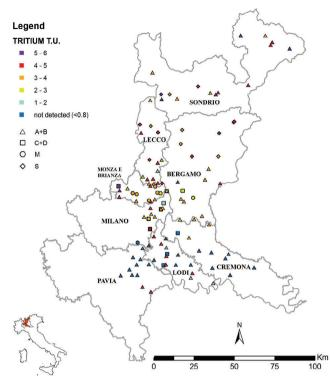


Fig. 5 - Tritium values distribution (T.U.) in the investigated area; values are ranked in 6 representative classes; symbols represent different aquifer groups (triangle: shallow aquifer (A+B); square: deeper aquifer (C+D); circle: mixed aquifers; diamond: spring).

Fig. 5 - Distribuzione dei valori di trizio (T.U.) nell'area di indagine; i valori sono distinti in 6 classi rappresentative; i simboli identificano i diversi gruppi acquiferi (triangolo: acquifero superficiale (A+B); quadrato: acquifero profondo (C+D); cerchio: acquifero misto; rombo: sorgente).

Tritium content results were classified in 6 significant classes of distribution (Fig.5). Specifically, 26 samples, all located in the southern sector of the region, have T.U. content lower than 0.8, which implies a relatively old groundwater with long time of residence in the aquifer. Other samples show tritium concentrations always higher than 1 T.U., with more than 70 samples (about 64% of the total) characterized by values higher than 3 T.U. This evidence suggests that the feed of tapped regional aquifer is strongly dependent upon meteoric recharge rate, since actual rainfall tritium values recorded in Italy range between 3 and 6 T.U. in winter months (IAEA 2013, Tazioli 2011).

To shed further light on the recharge conceptual model of the aquifer, a comparison between  $\delta^{18}O$  (%) and tritium content is proposed below (Fig.6).

From this comparison it is possible to identify three different groups of groundwater. The first group includes most of the samples, and is characterized by a tritium content always higher than 2 T.U. and  $\delta^{18}$ O less than -8.5%; this is typical of aquifer directly fed by recent infiltration and relatively short residence-time of tapped groundwater in the aquifer. As already highlighted by groundwater stable isotopes, the clear

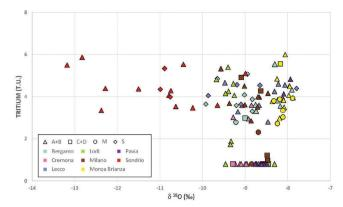


Fig. 6 -  $\delta^{18}$ O versus tritium concentration (T.U.) for 115 samples, different colours represent provinces, symbols represent different aquifer groups (triangle: shallow aquifer (A+B); square: deeper aquifer (C+D); circle: mixed aquifer; diamond: spring).

Fig. 6 -  $\delta^{18}$ O versus concentrazione di trizio (T.U.) per 115 campioni; i diversi colori rappresentano le province; i simboli identificano i diversi gruppi acquiferi (triangolo: acquifero superficiale (A+B); quadrato: acquifero profondo (C+D); cerchio: acquifero misto; rombo: sorgente).

heterogeneity in  $\delta^{18}$ O values is due to the wide altitude range of recharge areas.

The second group has T.U. concentrations higher than 2 with enriched values of  $\delta^{18}$ O (>-8.5%): this testifies a strong contribution of local recharge on aquifer feeding. This group includes all groundwater collected in Monza/Brianza Province and additional samples belonging to Lecco, Bergamo and Pavia Provinces. The relatively high content in tritium concentration, coupled with the enriched values of  $\delta^{18}$ O, enables us to infer that, within this limited area of Lombardy, the aquifer is particularly influenced by the groundwater/ surface water interaction linked to the high infiltration rate characterizing this area of Po Plain (Martinelli et al. 2018). The last group is represented by samples having tritium concentration lower than 0.8 T.U. with limited variation in  $\delta^{18}$ O. This groundwater was collected in Cremona, Pavia, Lodi and in a deep aquifer layer (brown squares or circles in Fig. 6) of Milan areas. These isotopic features prove that in this sector the aquifer is recharged by water from mountain areas, far from the Plain, and consequently characterized by relatively long residence times.

From this evidence, it is possible to establish that the shallow aquifers (triangles in Fig.6) in the northern area of the region, have groundwater always characterized by short residence time and directly dependent upon meteoric and local recharge. On the contrary, shallow aquifer groups in the Plain area show different residence times. Deeper aquifer groups (squares or circles in Fig.6), where sampled, naturally show a sharp trend toward "older" groundwater.

To deeply investigate the recharge mechanisms and the interaction between shallow and deep aquifer levels, analyses to determine <sup>13</sup>C in Dissolved Inorganic Carbon (DIC) on 60 selected samples were carried out.

In addition to groundwater isotopes, analyses on  $\delta^{13}$ C in DIC were performed. Due to the observed dominant calciumbicarbonate conditions in the aquifer, DIC is assumed to be equal to HCO<sub>3</sub> concentrations. The isotope data for  $\delta^{13}$ C in DIC vary between -13.0% and -7.4%; the correlation presented in Figure 7 shows a high variability in bicarbonate concentrations versus a relatively low variation in  $\delta^{13}$ C.

Most of the samples show  $HCO_3^-$  concentration values ranging between the minimum of 83 mg/l recorded in Sondrio Province to the maximum value of 381 mg/l measured in a sample collected in Lecco area, within a range of variation of  $\delta^{13}C$  of about -3%.

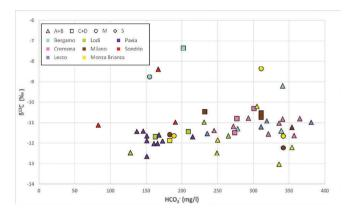


Fig. 7 -  $\delta^{13}C$  versus  $HCO_3^-$  concentration (mg/l) for 60 samples, different colours represent provinces, symbols represent different aquifer groups (triangle: shallow aquifer (A+B); square: deeper aquifer (C+D); circle: mixed aquifer; diamond: spring).

Fig. 7 -  $\delta^{13}$ C versus concentrazione di HCO<sub>3</sub> (mg/l) per 60 campioni; i diversi colori rappresentano le province; i simboli identificano i diversi gruppi acquiferi (triangolo: acquifero superficiale (A+B); quadrato: acquifero profondo (C+D); cerchio: acquifero misto; rombo: sorgente).

The  $\delta^{13}$ C data measured during this sampling survey, are typical values for DIC originated from soil CO<sub>2</sub> and dissolution of carbonates (Clark and Fritz 1997); in addition, the trend toward more enriched values (over -10% of  $\delta^{13}$ C) is an indication of further carbonate dissolution due to chemical reactions (i.e. cation exchange Ca by Na), which triggered further dissolution of carbonates.

#### Isotope results and aquifer pollution

Groundwater analyses show that, on a regional scale, nitrate concentrations do not exceed the legislation limit for drinking water of 50 mg/l of dissolved nitrate (D. Lgs. 31/2001). The demographic density and the associated high number of human activities are consistent with the highest nitrate concentrations recorded within the territories of Milan and, Monza/Brianza territories, in the southern sectors of Bergamo and Lecco Provinces and in the northern areas of Lodi and Cremona Provinces. In groundwater devoid of tritium, such as that collected in Pavia or Cremona Provinces, nitrate concentrations are very low, confirming that local recharge, surface water or pollutants deriving from human activities do not affect the groundwater flow in these areas.

Isotopes results for  $\delta^{15}$ N and  $\delta^{18}$ O in nitrate vary respectively between +1.1% and +19.7%, and between +0.2 and +10.3%. The most depleted values were detected in a sample collected in Sondrio Province, whereas the most enriched values are associated to a sample from Lodi area. To understand the origin and the processes involving dissolved nitrate in Lombardy aquifers,  $\delta^{15}N$  and  $\delta^{18}O$  data were compared with literature data, modified and updated, defined by Kendall (1998), only for the nitrates associated to manure and sewage, and with data defined in Aravena and Robertson (1998) and Caschetto et al. (2018). The obtained results are plotted in Figure 8.

The use of combined  $\delta^{15}$ N and  $\delta^{18}$ O generally reveals source separation and mixing relationship, as well as occurring degradation processes (Petitta et al. 2009; Sacchi et al. 2013).

In the study area the origin of nitrates is associated to two main sources: nitrates related to manure, animal waste and leakage from sewage pipelines (green box in Fig.8), and nitrates linked to the use of ammonium fertilizers (blue box in Fig.8).

The  $\delta^{18}$ O values show a range between 0.2% and 10.3 %0, with most of the values around 1.8%0 and 5.0 %0. Since nitrification is one of the main processes responsible for production of nitrates, and it has been documented that during nitrification 1/3 of the oxygen comes from the atmospheric  $O_2$ and 2/3 from the oxygen in the water (Anderson and Hooper 1983; Hollocher 1984), it is possible, based on the  $\delta^{18}$ O in H<sub>2</sub>O, to estimate the  $\delta^{18}$ O of the nitrate associated to nitrification of ammonium. Based on the same dataset of 45 samples,  $\delta^{18}O$ of groundwater ranges between -7.8 and -10.8 %, and tacking into account that the  $\delta^{18}O$  of the atmospheric  $O_2$  is +22‰, the nitrates associated to nitrification of ammonium in the study area should range between 0.1% and 2.1%. This range tends to be lower than the measured data. This estimation approach assumed that the water involved in nitrification is represented by the groundwater in each area; however, it is possible that the water used in the irrigation areas can be affected by some evaporation in the fields: this could partially explain the enrichment observed in the measured data compared to the estimated values.

The estimated  $\delta^{18}$ O values for nitrates suggested also that nitrate is mainly produced by nitrification of ammonium. The sources of ammonium in the study area could be urea, ammonium fertilizers and ammonium from manure and sewage. It is well documented that volatilization of ammonia enriches the remaining ammonium in <sup>15</sup>N, which could "move" the isotope composition of the nitrate from nitrification of urea and ammonium fertilizers toward the field of sewage and manure.

In addition, few samples show typical isotopes signature associated to denitrification processes (most enriched values), which are two wells located in Lodi Province and one in Cremona. Sacchi et al. (2013) demonstrate that in the southeast sector of the lower plain denitrification processes mainly occur when water table is shallower than 5 m from ground surface. Groundwater sampled at such a shallow depth in our survey confirms the occurrence of denitrification processes, but the limited number of samples with these characteristics does not allow a direct comparison with the results from previous studies.

Sulphate in groundwater is evenly distributed along the investigated area due both to natural and to anthropogenic

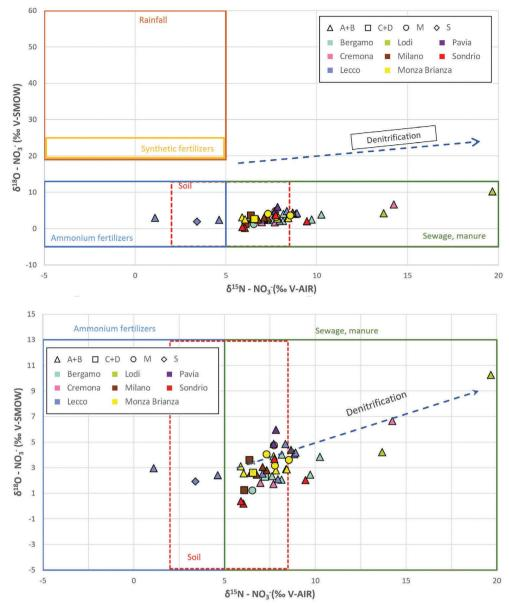


Fig. 8 -  $\delta^{15}$ N versus  $\delta^{18}$ O in dissolved nitrate for 48 samples, compared with literature data (Kendall 1998 mod., Aravena and Robertson 1998, Caschetto et al. 2018); upper panel complete overview, lower panel detail of interested fields; different colours represent provinces, symbols represent different aquifer groups (triangle: shallow aquifer (A+B); square: deeper aquifer (C+D); circle: mixed aquifer; diamond: spring).

Fig. 8 - δ<sup>15</sup>N versus δ<sup>18</sup>O nei nitrati disciolti per 48 campioni, confrontati con i dati di letteratura (Kendall 1998 mod., Aravena and Robertson 1998, Caschetto et al. 2018); in alto il grafico completo, in basso dettaglio dei campi di interesse; i diversi colori rappresentano le province; i simboli identificano i diversi gruppi acquiferi (triangolo: acquifero superficiale (A+B); quadrato: acquifero profondo (C+D); cerchio: acquifero misto; rombo: sorgente).

origin. Maximum concentrations were detected in Sondrio Province, whereas minimum concentrations, even below detection limit, were measured in the aquifer in the Cremona, Lodi and Pavia Provinces. The latter are the same pumping wells with both tritium and nitrates below the detection limits. This evidence confirms that this sector of the aquifer is not directly fed by local recharge.

Isotopes values for  $\delta^{34}$ S vary between -3.8% and +12.3%, while  $\delta^{18}$ O values range between 0.4% and +14%, not showing a depletion or enrichment trend along regional flow directions.  $\delta^{34}$ S most depleted value was detected in Lecco Province (-3.8%), on the contrary the most enriched one was measured in Bergamo Province (+12.3%).

To correctly assess source and processes involving dissolved sulphate in the regional aquifer,  $\delta^{34}$ S and  $\delta^{18}$ O were compared with literature data (Carucci et al. 2012), as shown in Figure 9. The data confirm that marine sulphate (evaporites, orange field in Fig.9) is one of the main sources of sulphate in the aquifer and the other one is linked to oxidation of sulphide minerals (green field in Fig. 9). Consequently, can be postulated that most of the sulphate is a mixture of these end members, but sulphate from fertilizers could be also considered as a source of this compound in groundwater. The relatively high sulphate concentrations in groundwater certainly allows to exclude an origin related to atmospheric deposition (blue field in Fig. 9).

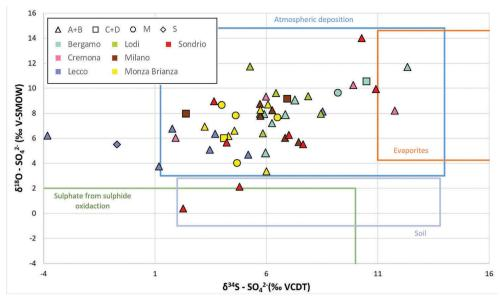


Fig. 9 -  $\delta^{34}$ S versus  $\delta^{18}$ O in dissolved sulfate for 52 samples, compared with literature data (Carucci et al. 2012); different colours represent provinces, symbols represent different aquifer groups (triangle: shallow aquifer (A+B); square: deeper aquifer (C+D); circle: mixed aquifers; diamond: spring).

Fig. 9 - δ<sup>34</sup>S versus δ<sup>18</sup>O nei solfati disciolti per 52 campioni, confrontati con i dati di letteratura (Carucci et al. 2012); i diversi colori rappresentano le province; i simboli identificano i diversi gruppi acquiferi (triangolo: acquifero superficiale (A+B); quadrato: acquifero profondo (C+D); cerchio: acquifero misto; rombo: sorgente).

#### Conclusions

Lombardy is one of the most inhabited regions of Italy, characterized by an increasing population density, and consequently of human activities, from north to south, as far as permitted by the physiography of the region. A detailed knowledge of aquifer systems in terms of recharge of the aquifers, groundwater flow and quality is a crucial point to safeguard water resources used for drinking purpose.

This study deals with the application on a regional scale of a multi-isotopic approach applied to an investigation, involving different Lombardy's provinces and water suppliers belonging to the Water Alliance. The results of the study provide an uncommon regional isotope characterization, confirming the usefulness of a multi-isotopic approach in defining origin and relative ages of groundwater resources, and in assessing the impact of human activities.

In detail, the most relevant findings and results obtained from the chemical and isotopic investigations carried out can be summarized as follows.

Groundwater chemistry is clearly calcium-bicarbonate in the whole region, with slight changes toward alkaline elements in few samples collected in the northern sector of the region, showing an increase in electrical conductivity from north to south.

Stable water isotopes demonstrated that aquifers are generally recharged by meteoric water coming from areas with different altitudes, as testified by the wide range of variability of both  $\delta^{18}$ O and  $\delta^{2}$ H values, decreasing with altitude increase. Nevertheless, in Monza/Brianza Province enriched values of stable isotopes highlighted a clear influence of local recharge linked to the high infiltration rate characterizing the aquifer in this portion of the region, possibly due to irrigation and direct surface-water infiltration.

Tritium results, which define groundwater relative age and turnover time of water within the aquifer, generally confirm the recharge conceptual model defined by groundwater stable isotopes. Most of the samples showed tritium concentration comparable or slightly lower than tritium detected in rainwater, testifying a regular and continuous renewal rate of groundwater resources and relatively short circulation times. On the other hand, in the southern area of the region, tritium values below detection limit measured in a significant number of wells, highlighted longer times of residence of groundwater in the aquifer, not directly influenced by rainwater.

Additional information was obtained through the use of  $\delta^{13}C$  isotope in DIC (Dissolved Inorganic Carbon), which revealed that the origin of DIC is mainly linked to carbonate dissolution, as confirmed also by carbon isotope fractionation values.

Through the help of  $\delta^{15}$ N and  $\delta^{18}$ O in dissolved nitrate, the origin of nitrate and the occurrence of degradation processes into the aquifer were preliminarily inferred. Nitrate in groundwater is associated both to ammonium fertilizers and to manure and leakage from sewage pipelines. Nitrate isotope signal suggests that, in the investigated area, significant degradation processes in the aquifer occur only to a limited extent and locally.

The plain area of Lombardy is the most affected by nitrate pollution, except for the area characterized by the lowest tritium content, where also nitrate is under detection limit. This portion of the aquifer can be considered sufficiently isolated and not directly influenced by local infiltration processes. Nitrate occurrence is mainly associated to shallow aquifers, but also deeper aquifer groups sometimes show relevant nitrate concentration.

The analyses of  $\delta^{34}$ S and  $\delta^{18}$ O in dissolved sulphates show

that the main sources of sulphate are associated with evaporites (marine sulphates) and oxidation of sulphide minerals. In agricultural areas, sulphate origin could be also correlated to the use of fertilizers. Even for sulphate no evidence of natural attenuation was highlighted by the isotope analyses.

We are confident the results obtained through this regional isotope screening will be useful for water suppliers, especially if coupled with further and deeper hydrogeological and hydro-geochemical research, for the optimization of future management options, applied to a more local scale or even down to the single water well.

Acknowledgment: This research has been carried out by a grant provided by "Rete Water Alliance - Acque di Lombardia" to the Earth Science Department, Sapienza University.

The authors would like to thank the members of Water Alliance and those involved, in particular: L. Mariani, M. Mariani, A. Sala and O. Longoni of BrianzAcque, L. Barilli, M.G. Guiso and M. Bernardi of Gruppo CAP, R. Provenzano, R. Gnecchi and R. Rossi of Lario Reti Holding, C. Bodini, G. Sala, M.C. Grassi, M. Finali, P. Vicentini and F. Guercilena of Padania Acque, V. Murgia and C. Mascheroni of Pavia Acque, M. Cremonesi and R. Izzo of Società Acque Lodigiane, F. Turcatti, D. Samaden and F. Di Clemente of SECAM, E. Pari, N. Vegini and F. Vavassori of Uniacque.

The authors would also like to thank the (blind) Reviewers and the Editors for their comments and suggestions that helped to improve this manuscript.

#### REFERENCES

- Anderson KK, Hopper AB (1983)  $O_2$  and  $H_2O$  are each the source of  $O_2$ in  $NO_2^-$  produced from  $NH_3$  by nitrosomonas: 15N-NMR evidence. FEBS-Lett. 164: 236-240. doi: 10.1016/0014-5793(83)80292-0
- Aravena R, Robertson WD (1998) Use of multiple isotope tracers to evaluate denitrification in ground water: study of nitrate from a large-flux septic system plume. Groundwater 36:975–981. doi: 10.1111/j.1745-6584.1998.tb02104.x
- ARPA Lombardia (2013) Stato delle acque sotterranee della provincia di Lecco. Rapporto annuale 2012. "State of groundwater in the province of Lecco. Annual Report 2012" DIPARTIMENTO DI LECCO
- ARPA Lombardia (2014). Stato delle acque sotterranee Fondovalle Valtellina. Rapporto annuale 2013. "State of groundwater Fondovalle Valtellina. Annual Report 2013" DIPARTIMENTO FONDOVAL-LE VALTELLINA
- Carucci V, Petitta M, Aravena R, (2012) Interaction between shallow and deep aquifers in the Tivoli Plain (Central Italy) enhanced by groundwater extraction: A multi-isotope approach and geochemical modeling. Applied Geochemistry 27: 266–280. doi:10.1016/j. apgeochem.2011.11.007
- Caschetto M, Robertson W, Petitta M, Aravena R (2018) Partial nitrification enhances natural attenuation of nitrogen in a septic system plume. Science of the Total Environment 625: 801-808. doi:10.1016/j.scitotenv.2017.12.329
- Clark ID, Fritz P (1997) Environmental Isotopes in Hydrogeology. Lewis Publishers, New York.
- Coleman ML, Sheppard TJ, Durham JJ, Rouse JE, Moore GR (1982) Reduction of water with zinc for hydrogen isotope analyses. Analytical Chemistry 54: 993–995. doi: 10.1021/ac00243a035

- Di Lorenzo T, Brilli M, Del Tosto D, Galassi DMP, Petitta M (2012) Nitrate source and fate at the catchment scale of the Vibrata river and aquifer (central Italy): an analysis by integrating component approaches and nitrogen isotopes. Environmental Earth Sciences 67: 2383-2398. doi:10.1007/s12665-012-1685-0
- Epstein S, Mayeda (1953) Variation of O-18 content of waters from natural sources. Geochimica Cosmichimica Acta 4: 213-224. doi: 10.1016/0016-7037(53)90051-9
- Garzanti E, Vezzoli G, Andò S (2011) Paleogeographic and paleodrainage changes during Pleistocene glaciations (Po Plain, northern Italy). Earth-Science Reviews 105(1): 25-48. doi:10.1016/j.earscirev.2010.11.004
- Giustini F, Brilli M, Patera A (2016) Mapping oxygen stable isotopes of precipitation in Italy. Journal of Hydrology: Regional Studies 8 (2016): 162-181. doi: 10.1016/j.ejrh.2016.04.001
- Gorla M, Lo Monaco D, Caschetto M, Cristaldi A, Lacchini Al, Sbarbati C, Marinelli V, Pascariello S, Righetti C, Simonetti R, Petitta M, Aravena R (2018) Mult-iisotopic approach at hydrogeological basin scale as useful tool for management and protection of groundwater resources for drinking use: the experience of CAP group (Milano Province, Italy) XVIII Giornata Mondiale dell'Acqua - Accademia Nazionale dei Lincei - La previsione idrogeologica sulla risorsa acqua
- Grönwall J, Oduro-Kwarteng S (2018) Groundwater as a strategic resource for improved resilience: a case study from peri-urban Accra. Environmental Earth Science 77, 6. doi:10.1007/s12665-017-7181-9
- Guffanti S, Pilla G, Sacchi E, Ughini S (2010) Characterization of the quality and origin of Lodigiano (Northern Italy) with hydrochemical and isotopic instrument. Italian Journal of Engineering Geology and Environment 1: 65-78. doi:10.4408/IJEGE.2010-01.0-05
- Hohener P, Aelion M, (2010) Fundamental of Environmental Isotopes and Their Use in Biodegradation In: "Environmental isotopes in biodegradation and bioremediation". CRC Press, Boca Raton.
- Hollocher TC (1984) Source of oxygen atoms in nitrate in the oxidation of nitrate by nitrobactor agilis and evidence against a P-O-N anhydrite mechanism in oxidative phosphorylation. Archives of Biochemistry and Biophysics 233: 721-727. doi:10.1016/0003-9861(84)90499-5
- Kendall C. (1998). Tracing sources and cycling of nitrate in catchments. In: Isotope Tracer in Catchment Hydrology, pp.519-576. (Kendall C. and McDonnell J.J. Eds). Elsevier, Amsterdam.

IAEA, 2013. http://www-naweb.iaea.org/napc/ih/IHS\_resources\_gnip.html

- Longinelli A, Selmo E (2003) Isotopic composition of precipitation in Italy: A first overall map. Journal of Hydrology 270 (1-2): 75-88. doi:10.1016/S0022-1694(02)00281-0
- Lucianetti G, Penna D, Mastrorillo L, Mazza R (2020) The role of snowmelt on the spatio-temporal variability of spring recharge in a dolomitic mountain group, Italian Alps. Water 12: 2256. doi:10.3390/ w12082256
- Marchina C, Bianchini G, Natali C, Pennisi M, Colombani N, Tassinari R, Knoeller K (2015) The Po water from the Alps to the Adriatic Sea (Italy): new insights from geochemical and isotopic ( $\delta^{18}$ O- $\delta$ D) data. Environmental Science and Pollution Research 22:5184-5203. doi:10.1007/s11356-014-3750-6
- Martinelli G, Dadomo A, De Luca DA, Mazzola M, Lasagna M, Pennisi M, Pilla G, Sacchi E, Saccon P (2018) Nitrate sources, accumulation and reduction in groundwater from Northern Italy: insights provided by a nitrate and boron isotopic database. Applied Geochemistry 91: 23-35. doi: 10.1016/j.apgeochem.2018.01.011
- Mook WG, de Vries JJ (2001) Environmental Isotopes in the Hydrological Cycle: Principles and Application, Volume I: Introduction, Theory, Methods, Review (W.G. Mook, editor), UNESCO/IAEA, Vienna, Austria and Paris France.
- Muttoni G, Carcano C, Garzanti E, Ghielmi M, Piccin A, Pini R, Sciunnach D (2003). Onset of major Pleistocene glaciations in the Alps. Geology 31(11): 989-992. doi:10.1130/G19445.1
- Petitta M, Aravena R, Fracchiolla D, Barbieri M (2009) Application of isotopic and geochemical tools for the evaluation of nitrogen cycling in an agricultural basin, the Fucino Plain, Central Italy. Journal of Hydrology 372:124–135. doi: 10.1016/j.jhydrol.2009.04.009

- Petitta M, Scarascia Mugnozza G, Barbieri M, Bianchi Fasani G, Esposito C (2010) Hydrodynamic and isotopic investigations for evaluating the mechanisms and amount of groundwater seepage through a rockslide dam. Hydrological Processes 24 (24): 3510-
- 3520. doi:/10.1002/hyp.7773 Petitta (2018) Primo screening isotopico dei sistemi acquiferi lombardi, nell'ambito dei territori gestiti dalle società del SII facenti parte della Water Alliance "First isotopic screening of Lombardy's aquifer system, in the area managed by SII societies, parto of Water Alliance"
- Pilla G, Sacchi E, Gerbert-Gaillard L, Zuppi GM, Peloso GF, Ciancetti G (2005) Origine e distribuzione dei nitrati in falda nella Pianura Padana occidentale (Province di Novara, Alessandria e Pavia) "Origin and distribution of nitrate in the western Padania plain aquifer (Provinces of Novara, Alessandria and Pavia)" Giornale di Geologia Applicata 2: 144-150. doi:10.1474/GGA.2005–02.0–21.0047
- Regione Lombardia & Eni Divisione AGIP (2002) Geologia degli acquiferi padani della Regione Lombardia. "Geology of padani aquifers in Lombardy Region" Carcano C. and Piccin A. (Eds), S.E.L.C.A. Firenze
- Rotiroti M, Bonomi T, Sacchi E, McArthur JM, Stefania GA, Zanotti C, Taviani S, Patelli M, Nava V, Soler V, Fumagalli L, Leoni B (2019) The effects of irrigation on groundwater quality and quantity in a human-modified hydro-system: The Oglio River basin, Po Plain, northern Italy. Science of the Total Environment 672: 342-356. doi:10.1016/j.scitotenv.2019.03.427
- Sacchi E, Acutis M, Bartoli M, Brenna S, Delconte CA, Laini A, Pennisi M (2013) Origin and fate of nitrates in groundwater from the central Po plain: Insights from isotopic investigations. Applied Geochemistry 34: 164-180. doi:10.1016/j.apgeochem.2013.03.008
- Sbarbati C, Colombani N, Mastrocicco M, Aravena R, Petitta M (2015) Performance of different assessment methods to evaluate contaminant sources and fate in a Coastal aquifer" Environmental Science and Pollution Research. doi:10.1007/s11356-015-4731-0

- Sbarbati C, Colombani N, Mastrocicco M, Petitta, M, Aravena R (2018) Reactive and mixing processes governing ammonium and nitrate coexistence in a polluted coastal aquifer. Geosciences 8, 210. doi: 10.3390/geosciences8060210
- Scardia G, De Franco R, Muttoni G, Rogledi S, Caielli G, Carcano C, Piccin A (2012) Stratigraphic evidence of a Middle Pleistocene climate-driven flexural uplift in the Alps. Tectonics 31(6). doi:10.1029/2012TC003108
- Silva SR, Kendall C, Wilkison DH, Ziegler AC, Chang CCY, Avanzino RJ (2000) A new method for collection of nitrate from fresh water and the analysis of nitrogen and oxygen isotope ratios. Journal of Hydrology 228: 22–36. doi: 10.1016/S0022-1694(99)00205-X
- Soler A, Canals A, Goldstein SL, Otero N, Antich N, Spangenberg (2002) Sulfur and Strontium Isotope Composition of the Llobregat River (Ne Spain): Tracers of Natural and Anthropogenic Chemicals in Stream Waters. Water, Air, and Soil Pollution 136: 207–224. doi:10.1023/A:1015231810548
- Stonestrom D., Andraski BJ, Cooper CA, Mayers CJ, Michel RL (2013) On the conversion of tritium units to mass fractions for hydrologic applications. Isotopes in Environmental and Health Studies, 49:2, 250-256. doi: 10.1080/10256016.2013.766610
- Tallini M, Adinolfi Falcone R, Carucci V, Falgiani A, Parisse B, Petitta M (2014) Isotope hydrology and geochemical modeling: new insights into the recharge processes and water-rock interactions of a fissured carbonate aquifer (Gran Sasso, Central Italy). Environmental Earth Science 72: 4957-4971. doi:10.1007/s12665-014-3364-9
- Tazioli A (2011) Landfill investigation using tritium and isotopes as pollution tracers. AQUA mundi – Am03030:083-092. doi:10.4409/ Am-030-11-0030
- Vélez-Nicolàs M, Garcià-Lopez S, Ruiz-Ortiz V, Sànchez-Bellon A (2020) Towards a Sustainable and Adaptive Groundwater Management: Lessons from the Benalup Aquifer (Southern Spain). Sustainability 12: 5215. doi:10.3390/su12125215

Acque Sotterranee - Italian Journal of Groundwater (2021) - AS36 - 501: 23 - 33