
QUADERNI DI ARCHEOLOGIA DELLA LIBYA

22



«L'ERMA» di BRETSCHNEIDER

QUADERNI DI ARCHEOLOGIA DELLA LIBYA

22

n.s. II, 2019

Quaderni di Archeologia della Libya n. 22, n. s. II

Direttore scientifico: Eugenio La Rocca

Comitato scientifico: Ahmed Hussein Y. Abdulkariem, Saleh Alhasi al-Agab, Barbara Barich, Matthias Bruno, Laura Buccino, Ahmed Buzaian, Vincenzo D'Ercole, Savino Di Lernia, Ginette Di Vita-Evrard, Mohamed M. al-Dueb, Serenella Ensoli, Mohamed Faraj Mohamed al-Faloos, Muftah Ahmed al-Haddad, Susan Kane, Mohamed al-Kawash, Eugenio Lo Sardo, Domenico Lo Vetro, Marco Maiuro, Attilio Mastino, David J. Mattingly, Oscar Mei, Oliva Menozzi, Vincent Michel, Peter Mitchell, Massimiliano Munzi, Luisa Musso, Emanuele Papi, Claudio Parisi Presicce, Farag M. al-Rashdi, Abdallah A. al-Rhaiby, José Remesal Rodríguez, Sergio Ribichini, Philipp von Rummel, Muftah A. al-Sholmani, Walter Trillmich, Mustafa Abdullah Turjman, Hafed Walda, Susan Walker

Redazione: Laura Buccino; Oliva Menozzi, Luisa Musso, Andrea Zocchi

Traduzioni a cura di: Crysta Kaczmarek (inglese) Mustafa Abdullah Turjman (arabo)

Impaginazione: Alessandra Lombardi

© Copyright 2020 «L'ERMA» di BRETSCHNEIDER

Via Marianna Dionigi 57 00193, Roma - Italy www.lerma.it 70 Enterprise Drive, Suite 2 Bristol, Ct 06010 - USA lerma@isdistribution.com con il contributo e la collaborazione di



Tutti i diritti riservati.

È vietata la riproduzione di testi e illustrazioni senza il permesso scritto dell'Editore.

Quaderni di archeologia della Libya. - 22, n.s. II - Roma : «L'ERMA» di BRETSCHNEIDER, 2019.

p. 222 + 12 (in arabo): ill.; 28 cm.

(Periodicità annuale. - Dal n. 1 al n. 13 : Quaderni di archeologia della Libia)

ISSN: 0079-8258

ISBN: 9788891319197 (volume cartaceo) ISBN: 9788891319180 (volume digitale)

CDD. 21 939.7

1. Archeologia - Africa romana

Norme editoriali scaricabili all'indirizzo: http://www.lerma.it/Downloads/QAL_NormeAutori.pdf

INDICE

Beni culturali in Libia oggi tra consapevolezza, salvaguardia, rischi antropici e naturali alla luce delle esperienze presentate al convegno di Chieti Behind the Buffer Zones. Archaeology at Risk & Illicit Traffic

7

Oliva Menozzi Editoriale

of Antiquities	7
ARTICOLI E NOTE	
Mohamed Omar M. Abdrbba Road Networks in Cyrenaica during the Greek and Roman Periods: Cyrene in Context	17
Morgan Belzic 'La Belle Endormie'. Une divinité funéraire de Cyrénaïque saisie à New York	25
Oscar Mei, Simona Antolini Archeologia ed epigrafia a Cirene in tempi di crisi: nuovi rinvenimenti dalla <i>chora</i> e dalla Necropoli Sud	45
Filippo Venturini Un mosaico con scena rituale da Berenice (Bengasi)	65
Mahmoud Khalifa Hadia Sidi Mohamed Sherif Site (Lepcis Magna Coastal Area)	75
Sufyan al-Dabeeb The Effect of Roman Civilization in Bani Walid Area	85
Andrea Zocchi, Laura Buccino Lo strano caso della testa marmorea rinvenuta nel fiume Hudson: Leptis Magna sulle pagine de <i>The New York Times</i> negli anni Venti del Novecento	93

RASSEGNA DI STORIA DEL NORD AFRICA a cura di Marco Maiuro

Nicoletta De Troia Identità e mobilità in età tardoantica: la fascia presahariana lungo i confini dell'Africa romana	133
ARCHIVI E RISORSE DIGITALI PER IL PATRIMONIO STORICO E ARCHEOLOGICO DEL NORD AFRICA a cura di Luisa Musso	
Marina Gallinaro The ASArt-DATA Project: Current Perspectives on Central Saharan Rock Art	157
Catherine Dobias-Lalou, Alice Bencivenni IGCyr - GVCyr: un doppio corpus di iscrizioni greche della Cirenaica on-line	167
ATTUALITÀ. TUTELA, FORMAZIONE, CONVEGNI ED EVENTI a cura della Redazione	
Ahmed Hussein Y. Abdulkariem Intervention at Archaeological Sites in the Time of Crisis and War. Qasr Libya Site as a Model	173
Maria Giorgia Di Antonio, Abdulrahim Saleh Shariff La <i>chora</i> di Cirene: aggiornamenti su monitoraggio, <i>survey</i> e studio delle <i>buffer zones</i> a cura del <i>team</i> congiunto del Dipartimento di Antichità della Libia (DoA) e della Missione Archeologica dell'Università di Chieti	179
ABDULADIM NATTAH The Libyan-Italian Cooperation between the Center for Libyan Archives and Historical Studies (CLArHS), the Department of Antiquities of Libya (DoA) and the Archaeological Mission of Università Roma Tre	187
Oscar Mei Gastone Buttarini (1949-2019): mezzo secolo di restauri in Libia	189
Barbara Davidde Petriaggi L'attività dell'Istituto Centrale per il Restauro (ICR) in Libia: conservazione e formazione	197
Julia Nikolaus, Louise Rayne, Nichole Sheldrick The EAMENA and MarEA Projects: Notes on Current Training and Research in Libya and Beyond	203

Elena Calandra	
L'Istituto Centrale per l'Archeologia (ICA) e le missioni italiane all'estero	207
Giuseppina Capriotti Vittozzi	
Italian Archaeology in Egypt and MENA Countries (IAM 1 and 2). Archaeological Conference,	
Cairo-Alexandria, December 7-9, 2017; Cairo, December 5-8, 2018	211
Andrea Zocchi	
LyDAr Database. Aims and Features. Workshop, Tripoli, November 15, 2018	213
Laura Buccino, Mustafa Abdullah Turjman, Andrea Zocchi	
The Department of Antiquities of Libya and the Italian Archaeological Missions	
Working in Libya. Meeting, Rome, Libyan Academy, September 16, 2019	217

Archivi e Risorse Digitali per il Patrimonio Storico e Archeologico del Nord Africa

a cura di Luisa Musso

The ASArt-DATA Project: Current Perspectives on Central Saharan Rock Art

Marina Gallinaro

Rock art is one of the most significant aspects of Saharan cultural heritage. The recent critical political developments determined the inaccessibility of many sites, raising the risk of destruction of the artworks, already significantly endangered by natural and anthropic threats. It is urgent to propose concrete actions to improve the understanding of this heritage and raise awareness of its extraordinary value, as a testimony of the past, as well as a resource for the future. The ASArt-DATA Project aims to contribute to these issues with a strict set of tasks addressed to strengthen the connection between anthropological research and cultural heritage.

Rock art represents an extraordinary window into the past. Paintings and engravings are often the most tangible remains of the social and symbolic world of ancient societies. Furthermore, the artworks can also provide remarkable insights about their materiality (e.g. raw materials, techniques of productions, etc.), revealing important information about the technical expertise of their creators and their knowledge of the surrounding resources and landscape.

Africa hosts dense concentrations of rock art galleries located all over the continent. A recent estimate featured more than 500,000 sites¹. This figure represents a minimum number; more sites remain unknown, and many sites are no longer visible. This impressive heritage is hampered by two main issues, one related to its extreme fragility, and the other due to its recurrent marginality in archaeological and anthropological research, as it has been the case in the Saharan area.

The Saharan massifs show significant concentrations of rock art sites, and the central massifs located in Algeria and Libya specifically play a unique role. Here, in the 1980s, two of the main concentrations located in the adjacent massifs of Tassili n'Ajjer (Algeria) and Tadrart Acacus (Libya) were included in the UNESCO World Heritage List as the first African rock art sites, in 1982 and 1985 respectively. Others (9) were added many years later, however, only one of which is located in North Africa (i.e. the nearby Ennedi Massif: Natural and Cultural Landscape, in Chad, *Fig.* 1).

Rock art is mainly found in open-air contexts, ranging from isolated boulders to exposed cliffs and, in the most favourable cases, on the walls of rock shelters and caves, resulting in continuous exposure to atmospheric agents and millennia of dramatically changing environments. The collapse and degradation of cliffs due to thermoclastic processes, as well as other natural processes deriving from wind erosion and biochemical activities, have caused irreparable damage to the art (e.g. exfoliation and detachment of the painted surfaces, vaishing, etc.²). The fragility of the




Fig. 1 - Map of Africa with the location of World Heritage Sites with rock art: 1. Tassili n'Ajjer; 2. Rock-Art Sites of Tadrart Acacus; 3. Ennedi Massif: Natural and Cultural Landscape; 4. Ecosystem and Relict Cultural Landscape of Lopé-Okanda; 5. Kondoa Rock-Art Sites; 6. Chongoni Rock-Art Area; 7. Tsodilo; 8. Twyfelfontein or /Ui-//Aes; 9. Matobo Hills; 10. Mapungubwe Cultural Landscape; 11. Maloti-Drakensberg Park.

rock art is further increased by anthropic causes related to: 1) programs of indiscriminate economic development (e.g. oil exploitation, building activities, mining, intensive agriculture programs and sudden intense fluxes of tourism); 2) involuntary damage due to the frequentation of the sites for pastoral activities, or due to invasive rock art-focused visits by autonomous tourists; 3) deliberate vandalism (e.g. graffiti, scratching, detachment and looting³).

Additionally, the marginal role that the rock art research plays in the mainstream of archaeological and anthropological debate has reduced the strategic interest in this heritage and impedes a mature local and international awareness of its cultural value. The effort to integrate rock art within more general archaeological and anthropological work faces both methodological and theoretical challenges, the difficulty of dating and the frequent lack of the documentation necessary for systematic analysis of the massive quantity of represented motifs.

This state of the art has been dramatically impacted by the effects of the political and social crisis generated by the so-called Arab Springs since the early months of 2011. Since then, the region has become dangerous and abandoned, with the result that, in 2016, the World Heritage Site of the Rock-Art Sites of Tadrart Acacus has been included in the list of sites in danger, along with all the other Libyan World Heritage Sites⁴.

PROJECT BACKGROUND

"Ancient Saharan Art - Decoding Art through Theoretically-sounded Archive" (ASArt-DATA) is a three-year project, funded by the European Union's Horizon 2020 Research and Innovation programme under the Marie Skłodowska-Curie grant agreement No 795744 (H2020-MSCA-IF-2017 Global Fellowship). The project started in January 2019 and is structured into different phases conducted between the Sapienza - Università di Roma and the Cotsen Institute of Archaeology of the University of California Los Angeles (UCLA)⁵. The aim of the project is to propose a new theoretical and methodological approach to prehistoric rock art through an integrated

di Scienze dell'Antichità, and my supervisors for their continuous support and discussion; Willeke Wendrich, Director of the Cotsen Institute, for the kind welcome at the Cotsen Institute and for consultancy and discussions on Digital Humanities; and Deidre Whitmore, head of the Digital Archaeological Lab (DAL) of the Cotsen Institute, for the IT support for the building of the webAtlas. I also thank Donatella Calati, Adriana Ravenna, Anne-Michelle and Axel Van Albada for sharing their data, Roberta Simonis, Gianpaolo Rossi, Andras Zboray for their support to the project and future collaborations, and Giancarlo Buzzanca and Mario Santana Quinteiro for the discussions on technical and ethical issues. A particular thanks to the Department of Antiquities of Libya in Tripoli, represented by Dr Mohamed Faraj Mohamed al-Faloos, and to Mustafa Abdullah Turjman for his support.

³ See for instance Di Lernia, Gallinaro, Zerboni 2010.

⁴ Report of the Decisions Adopted During the 40th Session of the World Heritage Committee (Istanbul/UNESCO, 2016): https://whc.unesco.org/archive/2016/whc16-40com-19-en.pdf.

⁵ According to the funding programme, the project includes a set of interconnected actions, here highly synthesized. The funding is granted to Sapienza - Università di Roma (specifically, to the Dipartimento di Scienze dell'Antichità); the Author is the Marie Skłodowska-Curie Researcher that designed the research and executes the project, with the main scientific supervision of Savino Di Lernia, Dipartimento di Scienze dell'Antichità, and Director of the Archaeological Mission in the Sahara, and Richard G. Lesure of the Cotsen Institute of Archaeology - UCLA for the outgoing phase in Los Angeles. I warmly thank: Giorgio Piras, Director of the Dipartimento

study of the artworks, combining archaeology, anthropology, visual studies, digital humanities and cultural resource management.

The primary focus of the research is the Saharan rock art of the Tadrart Acacus and Messak Libyan massifs, located in the core of the Saharan desert (*Fig.* 2). The project is part of a larger body of archaeological research programmes and cultural resource management activities carried out by the Archaeological Mission in the Sahara of the Sapienza - Università di Roma (formerly Italo-Libyan Archaeological Mission in the Acacus and Messak), directed since 2003 by Savino Di Lernia, after Mario Liverani (1998-2002) and Fabrizio Mori (1955-1997)⁶.

Rock art covers in this area a long time period, spanning at least from the VIII mill. BCE to recent times, and it is characterised by different styles (Fig. 3), subjects and techniques that have been tentatively correlated to the complex archaeological context reconstructed for the study area7. The first rock art evidence in the area was discovered in the Messak area in the second half of the 1800s8, and in the Tadrart Acacus only around the mid-1900s9. Since then rock art assumes a relevant role in the first exploration and archaeological research of the region, due to the impressive quality of the rock art galleries¹⁰. This research primarily focused on a few sites or delimited areas, due in part to technical and accessibility limitations¹¹, whereas from the 1990s extensive surveys resulted in the documentation of a large number of rock art sites all over the Tadrart Acacus and Messak massifs. These surveys were carried out by institutional archaeological missions, in particular, the Archaeological Mission of the Sa-

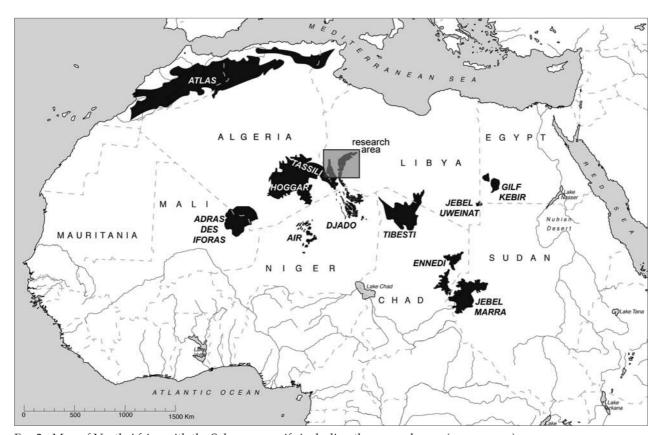


Fig. 2 - Map of North Africa with the Saharan massifs including the research area (gray square).

 $^{^6}$ See more details in DI LERNIA 2005, and 2018a; DI LERNIA, GALLINARO 2011, and 2014, and references herein.

 $^{^7}$ More detail in Di Lernia, Gallinaro 2011; Gallinaro 2013; Di Lernia 2017.

⁸ Barth 1857-1858.

⁹ Mori 1965.

 $^{^{10}}$ For a more detailed overview and analysis of the different stages of the rock art research in the area see Di Lernia, Zampetti 2008; Gallinaro 2013; Di Lernia 2018b, and references herein.

¹¹ See for instance Graziosi 1942; Mori 1965, and 1998; Jelinek 2004; Graziosi 2005; Mori 2008.



Fig. 3 - Examples of styles of the Rock-Art Sites of Tadrart Acacus.

pienza - Università di Roma in the Tadrart Acacus and the Messak massifs¹², British research teams focused on the northeastern side of the Messak massif, mainly in the area of Wadi al-Ajal¹³, as well as by independent travellers both in the Tadrart Acacus and Messak¹⁴, in some cases with a remarkable care and systematicity¹⁵.

After the end of the embargo of the 1990s in Libya, the number of independent travellers and amateurs rapidly rose, with a consequent increase in the number of the recorded rock art sites. However, these materials are only partially published, often among a plethora of generic publications. The previously mentioned political turmoil started with the Arab Spring in Libya marked the end of fieldwork activities and the sudden interruption of many actions related to the preservation and sustainable management of cultural heritage in the area¹⁶. Among others, one of the targets of the then ongoing "Messak Project" was the creation of a comprehensive database and pilot studies on rock art¹⁷.

RESEARCH PROGRAMME

The ASArt-DATA research programme includes four principal objectives with archaeological research questions, as well as a more general interest in the role of the rock art study in the archaeological and anthropological research, and issues related to the dissemination and management of the rock art heritage. The different goals are intertwined and aimed to:

- 1) create a digital open access webAtlas of the Tadrart Acacus and Messak rock art;
- 2) trace a new theoretical framework for the interpretation of rock art produced by Saharan Pastoral Neolithic communities living in the area between the late VII and the I mill. BCE;
- 3) integrate rock art studies with archaeological and anthropological research;
- 4) raise the awareness on the preservation, promotion, and transmission of rock art heritage as a meaningful trans-cultural agent.

 $^{^{12}}$ Cremaschi, Di Lernia 1998; Cremaschi, Zampetti, Zerboni 2005; Di Lernia, Zampetti 2008.

¹³ Mattingly 2003, and 2007; Barnett 2019.

¹⁴ Lutz, Lutz 1995; Gauthier et al. 1996; Le Quellec 1998; Choppy

et al. 2002.

¹⁵ Van Albada, Van Albada 2000.

¹⁶ See more detail in DI LERNIA, GALLINARO 2014; DI LERNIA 2018a.

¹⁷ Di Lernia 2011; Gallinaro et al. 2012; Biagetti et al. 2013.

The webAtlas

After many years of research in the Saharan massifs, the improvement of IT technologies and the diffuse use of online resources, now allow the management of a cross-checked list of sites, a digital webAtlas. Several web archives published in the last years include many materials on central Saharan rock art (e.g. the "South African Rock Art Digital Archive - SARADA", published by the Rock Art Research Institute, University of the Witwatersrand, Johannesburg; or the recent archive by the British Museum in collaboration with the "Trust for African Rock Art - TARA"18). The existing archives, however, are non-systematic image repositories, without adequate environmental and archaeological contextual information on the rock art sites¹⁹. These archives focus, in fact, on the photos of artworks, selections of images on specific subject/style, or the publication of full archives, the aims of which are substantial different to be

useful as informative resources suitable for big data mining.

The webAtlas proposed here will be 'site-oriented' and based on an in-depth, theoretically framed logical and keyword organization. The database will hold general information about the sites, organized into five main blocks including position and geomorphology; type of site and landscape; main rock art features; other archaeological info; and data source. For each site, a synthetic description and a selection of images will be published as well. It will have an easyto-use graphical interface and a flexible and modular structure that will be the key-tool to address the main issues of Saharan prehistoric art, including research, cultural heritage resource management, dissemination and communication. The Atlas will mainly rely on the archive of the rock art sites of the Archaeological Mission in the Sahara, and on other datasets from private archives and published data, for a total amount of more than 2,000 sites (Fig. 4; Table 1).

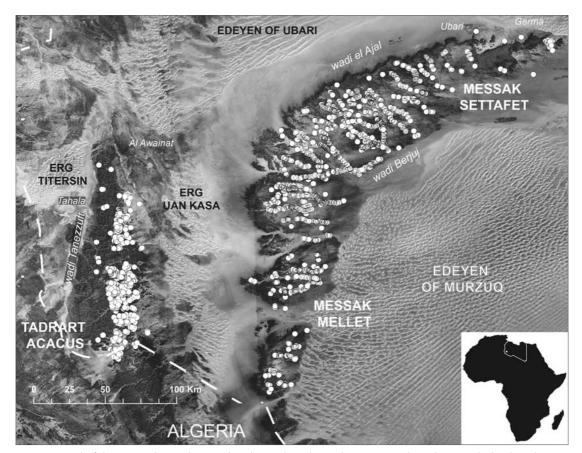


Fig. 4 - Detail of the research area licensed to the Archaeological Mission in the Sahara with the distribution of rock art sites included in the webAtlas.

¹⁸ https://africanrockart.britishmuseum.org.

¹⁹ See also Di Lernia 2018a.

Data Source	Area	Project		
The Archaeological Mission in the Sahara	Tadrart Acacus	in the massif by Fabrizio Mori betwee 1955 and 1990's (Mori 1965, and 1998) Geoarchaeological surveys carried or in the 1990s by Mauro Cremaschi and S vino Di Lernia (Cremaschi, Di Lernia 1999 Systematic rock art surveys developed between 2001 and 2008, carried out between 2001 and 2008, carried out between 2005; Di Lernia, Daniela Zampetti ar colleagues (Cremaschi, Zampetti, Zerbo 2005; Di Lernia, Zampetti 2008; Zampetti 2008) "The Tifinagh Rock Inscriptions in the Tadrart Acacus Mountains (SW Libya an Unknown Endangered Heritag (EAP265)" project, developed in 2006 (Biagetti et al. 2012) "Saharan Waterscapes" project, carried out between 2008 and 2010 (Di Lernia al. 2012)		
	Messak	• Rescue survey "Messak Settafet Road Survey - MSRS", carried out in 2000, in the central part of the massif, elicited by oil exploitation activities (Cremaschi, Di Lernia 2000) • "Messak Ceremonial Monuments Project - MCMP", targeted research project undertaken between 2007 and 2010 (Di Lernia, Gallinaro 2010; Di Lernia et al. 2013; Gallinaro, Di Lernia 2018) • "Messak Project. Cultural and Natural Preservation and Sustainable Tourism - MP", undertaken between 2010 and 2011 (Di Lernia 2011; Gallinaro et al. 2012; Biagetti et al. 2013)		
Axel and Anne-Michelle Van Albada Archive	Messak	Independent surveys carried out between 1984 and 2001		
Adriana Ravenna and Sergio Scarpa Falce Archive	Tadrart Acacus	Independent surveys carried out in the 1990's and 2000's		
Donatella Calati and Aldo Boccazzi Archive	Tadrart Acacus	Independent surveys carried out in the 1990's		

 $\ensuremath{\mathsf{TABLE}}\, 1$ - List of data included in the web Atlas of the ASArt-DATA Project.

It is important to bring attention to the 'ethical issues' related to the publication of digital open access archives, that will be constantly monitored and guaranteed in the ASArt-DATA Project. A specific Memorandum of Understanding (MoU), signed by the Department of Antiquities of Libya (DoA) and the Dipartimento di Scienze dell'Antichità - Sapienza - Università di Roma, establishes a formal agreement with the only Libyan institution devoted to safeguarding, conservation and management of the cultural heritage. The MoU regulates the ethical issues related to the dissemination of sensitive data (e.g. coordinates, accessibility, etc.) as well as the rules in terms of intellectual property.

The tracing of a new theoretical framework for the rock art produced by Saharan Pastoral Neolithic communities

After a long and heated debate on style and chronology²⁰, different approaches were adopted to the study of this rock art evidence, including structuralist perspectives, semiological-contextual analysis²¹, and ethnoarchaeological modelling²². The recent inaccessibility of many rock art sites has interrupted or partially hampered a new promising season of research, characterized by the development of indirect dating methods²³, wide integrated contextual approaches²⁴ and cognitive and phenomenological approaches²⁵.

The specific research focus of the ASArt-DATA is to propose a comprehensive archaeological and anthropological investigation of the rock art, focusing on those produced by the mobile pastoralists who inhabited this region from 6300 and 850 BCE, in more favourable environmental conditions than in subsequent periods (a greener Sahara). The research process will move from a specific and micro-/mesoregional scale of analysis of the represented figures (with the main focus placed on human representation), outlining variability and local sets of regularities, to a subsequent search for enforcing regularities at the macro-regional scale.

A corpus of the main pastoral rock art sites, selected from the webAtlas archive, will be digitally re-

corded from existing sources. Innovative techniques of image processing and digital enhancement techniques²⁶ will result in the ability to obtain high quality and accurate 2D recordings, coping with faint colours and vanishing and overlapping figures. The development of a 'theoretically-oriented database', built on the basis of an integrated theoretical background, combining anthropology, visual studies and digital humanities, will support a detailed iconographic analysis, favouring interpretative models of data patterning in order to reveal the ideological interactions of the Saharan region during the Pastoral Neolithic period from its formative phases.

The integration of rock art studies with archaeological and anthropological research

The European tradition of research has not adequately fostered the integration of archaeology and anthropology, and, in particular, rock art studies remained inadequately integrated and understood. The ASArt-DATA Project will adopt a transdisciplinary approach and help address this deficiency, using Pastoral Saharan communities as a case study for a comprehensive approach. The creation of an interdisciplinary and international working group involving colleagues and students in archaeology and anthropology, as well as the organization of specific workshops or thematic sessions in international conferences, will be additional tools used to foster a reassessment of disciplinary integration.

Raising awareness on the preservation, promotion, and transmission of rock art heritage as a meaningful trans-cultural agent

As briefly outlined in the introduction of this paper, rock art is one of the most fragile expressions of heritage, but at the same time, it could be one of the most powerful tools to raise the awareness of the cultural value of the remains of the past. Rock art, thanks to its immediate visual power, has an extraordinary emotional impact on contemporary observers. A specific objective of the ASArt-DATA Project is to exploit this underdeveloped potential, with the ultimate goal to strengthen the connection between

²⁰ See for instance Gallinaro 2013; Le Quellec 2013; Di Lernia 2018b, and references herein.

²¹ Striedter 1983; Holl 2004.

²² Smith 1993; Di Lernia 2008.

²³ Huyge et al. 2011; Mercier et al. 2012.

²⁴ Gallinaro 2013; Kuper 2013; Gallinaro 2016; Riemer, Kröpelin, Zboray 2017.

²⁵ Honoré 2019

²⁶ For instance DStretch software: HARMAN 2008.

archaeological and anthropological studies and between academia and the general public. Combined sets of actions, including the online publication of the webAtlas, public lectures, the use of social media, as well as seminars and programmatic meetings, will be addressed to different stakeholders (e.g. local institutions, international bodies devoted to the management, conservation and promotion of rock art, and the general public) as first tangible steps toward this broad and inclusive perspective.

It is noteworthy that relevant parts of the web-Atlas will be immediately available in Arabic, from the first on-line publication, and a specific effort will be devoted to a full translation by the end of the project, to guarantee the accessibility of the data to Libyans and other North African people. Furthermore, a simplified handbook with the basic instructions for the use and implement of the webAtlas will be shared (in English and Arabic) with the DoA, possibly followed by a training of selected personnel.

The ASArt-DATA Project will end in December 2021, but the webAtlas online access will be guaranteed for at least five additional years with continuous updating of the website²⁷, managed by Sapienza - Università di Roma. Hopefully, it will become a permanent online tool. All possible efforts will be devoted to the implementation of the webAtlas with the surrounding areas, involving further research groups, local institutions and international bodies focused on the preservation and dissemination of cultural heritage.

BIBLIOGRAPHICAL ABBREVIATIONS

- BARNETT 2019 T. BARNETT, An Engraved Landscape. The Rock Carvings of the Wadi al-Ajal, South West Libya, I-II, London 2019.
- Barth 1857-1858 H. Barth, Reisen und Entdeckungen in Nord- und Central-Afrika in den Jahren 1849 bis 1855, Gotha 1857-1858.
- Biagetti et al. 2012 S. Biagetti, A. Ait Kaci, L. Mori, S. Di Lernia, Writing the Desert: the 'Tifinagh' Rock Inscriptions of the Tadrart Acacus (Southwestern Libya), in Azania: Archaeological Research in Africa, 47, 2, 2012, pp. 153-174.

- BIAGETTI et al. 2013 S. BIAGETTI, E. CANCELLIERI, M. CREMASCHI, C. GAUTHIER, Y. GAUTHIER, A. ZERBONI, M. GALLINARO, The 'Messak Project': Archaeological Research for Cultural Heritage Management in SW Libya, in JAA, 11, 1, 2013, pp. 55-74.
- Choppy et al. 2002 J. Choppy, B. Choppy, J.-L. Le Quellec, S. Scarpa Falce, A. Scarpa Falce, *Images rupestres en Libye, Aouis*, Paris 2002.
- Cremaschi, Di Lernia 1998 M. Cremaschi, S. Di Lernia (eds), Wadi Teshuinat. Palaeoenvironment and Prehistory in South-Western Fezzan (Libyan Sahara), Milano 1998.
- Cremaschi, Di Lernia 2000 M. Cremaschi, S. Di Lernia, Lasmo N-FC 174 Concession Area. The Messak Settafet Rescue Operation (Libyan Sahara). Preliminary Report, Tripoli-Rome 2000.
- Cremaschi, Zampetti, Zerboni 2005 M. Cremaschi, D. Zampetti, A. Zerboni, Different Paths: Rock Art, Sites and Territories in Wadi Raharmellen (Tadrart Acacus Libyan Sahara), in Origini, 27, 2005, pp. 191-217.
- DI LERNIA 2005 S. DI LERNIA, Incoming Tourism, Outgoing Culture: Tourism, Development and Cultural Heritage in the Libyan Sahara, in The Journal of North African Studies, 10, 3-4, 2005, pp. 441-457.
- DI LERNIA 2008 S. DI LERNIA, Tendenze e prospettive nello studio dell'arte rupestre africana, in DI LERNIA, ZAMPETTI 2008, pp. 329-338.
- DI LERNIA 2011 S. DI LERNIA (ed.) The Messak Project: Cultural and Natural Heritage and Sustainable Tourism. The Geo-Database of the Messak (Deliverable D1), Roma 2011.
- DI LERNIA 2017 S. DI LERNIA, Archeologia Africana. *Preistoria, storia antica e arte rupestre,* Roma 2017.
- DI LERNIA 2018a S. DI LERNIA, A (Digital) Future for Saharan Rock Art?, in African Archaeological Review, 35, 2018, pp. 229-319.
- DI LERNIA 2018b S. DI LERNIA, The Archaeology of Rock Art in Northern Africa, in D. Bruno, J. Mc-Niven (eds), The Oxford Handbook of the Archaeology and Anthropology of Rock Art, Oxford 2018, pp. 95-122.
- DI LERNIA, GALLINARO 2010 S. DI LERNIA, M. GALLINARO, The Date and Context of Neolithic Rock Art in the Sahara: Engravings and Ceremonial Monuments from Messak Settafet (South-West Libya), in Antiquity, 84, 326, 2010, pp. 954-975.

- DI LERNIA, GALLINARO 2011 S. DI LERNIA, M. GAL-LINARO, Working in a UNESCO WH Site. Problems and Practices on the Rock Art of the Tadrart Acacus (SW Libya, Central Sahara), in JAA, 9, 2, 2011, pp. 159-175.
- DI LERNIA, GALLINARO 2014 S. DI LERNIA, M. GALLINARO, Libya Before and After the Conflict: What Future for its Cultural Heritage?, in A. CASTILLO (ed.), Archaeological Dimension of World Heritage. From Prevention to Social Implications, New York 2014, pp. 73-87.
- DI LERNIA, GALLINARO, ZERBONI 2010 S. DI LERNIA, M. GALLINARO, A. ZERBONI, *Unesco Word Heritage Site Vandalized. Report on Damages to Acacus Rock Art Paintings (SW Libya)*, in *Sahara. Prehistory and History of the Sahara*, 21, 2010, pp. 59-76.
- Di Lernia, Zampetti 2008 S. Di Lernia, D. Zampetti (a cura di), La Memoria dell'Arte. Le pitture rupestri dell'Acacus tra passato e futuro, Firenze 2008.
- DI LERNIA et al. 2012 S. DI LERNIA, I. MASSAMBA N'SIALA, A. ZERBONI 'Saharan Waterscapes'. Traditional Knowledge and Historical Depth of Water Management in the Akakus Mts. (SW Libya), in L. Mol, T. Sternberg (eds), Changing Deserts. Integrating People and their Environment, Cambridge 2012, pp. 101-128.
- DI LERNIA *et al.* 2013 S. DI LERNIA, M.A. TAFURI, M. GALLINARO, F. ALHAIQUE, M. BALASSE, L. CAVORSI, P.D. FULLAGAR, A.M. MERCURI, A. MONACO, A. PEREGO, A. ZERBONI, *Inside the "African Cattle Complex": Animal Burials in the Holocene Central Sahara*, in *PLOS ONE*, 8, 2, 2013 (https://journals.plos.org/plosone/article/file?id=10.1371/journal.pone.0056879&type=printable).
- Gallinaro 2013 M. Gallinaro, Saharan Rock Art: Local Dynamics and Wider Perspectives, in Arts, 2, 2013, pp. 350-382.
- Gallinaro 2016 M. Gallinaro, Rock Art Landscape of the Central Saharan Massifs: a Contextual Analysis of Round Heads Style, in M. Gutierrez, E. Honoré (éd.), L'art rupestre d'Afrique. Actualité de la recherche. Actes du Colloque international (Paris, 15-17 janvier 2014), Paris 2014, pp. 121-136.
- Gallinaro, Di Lernia 2018 M. Gallinaro, S. Di Lernia, *Trapping or Tethering Stones (TS): A Multifunctional Device in the Pastoral Neolithic of the Sahara*, in *PLOS ONE*, 13, 1, 2018 (https://journals.plos.org/plosone/article/file?id=10.1371/journal.pone.0191765&type=printable).

- Gallinaro et al. 2012 M. Gallinaro, C. Gauthier, Y. Gauthier, J.-L. Le Quellec, S. Abdel Aziz, S. Biagetti, L. Boitani, E. Cancellieri, L. Cavorsi, I. Massamba N'Siala, A. Monaco, A. Vanzetti, A. Zerboni, S. Di Lernia, *The Messak Project. Cultural and Natural Preservation and Sustainable Tourism (South-Western Libya)*, in *Antiquity*, 86, 331, 2012 (http://www.antiquity.ac.uk/projgall/gallinaro331/).
- Gauthier *et al.* 1996 Y. Gauthier, C. Gauthier, A. Morel, T. Tillet, *L'art du Sahara*. *Archives des sables*, Paris 1996.
- Graziosi 1942 P. Graziosi, L'Arte Rupestre della Libia, Napoli 1942.
- Graziosi 2005 P. Graziosi, Arte rupestre del Fezzan (missioni Graziosi 1967 e 1968), a cura di A. Vigliardi, Firenze 2005.
- Harman 2008 J. Harman, *Using Decorrelation Stretch to Enhance Rock Art Image*. Originally presented at American Rock Art Research Association Annual Meeting May 28, 2005. Updated May, 2008 (http://www.dstretch.com/AlgorithmDescription.html).
- HOLL 2004 A. HOLL, Saharan Rock Art. Archaeology of Tassilian Pastoralist Iconography, Lanham 2004.
- Honoré 2019 E. Honoré, Prehistoric Landmarks in Contrasted Territories: Rock Art of the Libyan Desert Massifs, Egypt, in Quaternary International. The Journal of the International Union for Quaternary Research, 503, B, 2019, pp. 264-272.
- Huyge et al. 2011 D. Huyge, D.A.G. Vandenberghe, M. De Dapper, F. Mees, W. Claes, J.C. Darnell, First Evidence of Pleistocene Rock Art in North Africa: Securing the Age of the Qurta Petroglyphs (Egypt) through OSL Dating, in Antiquity, 85, 330, 2011, pp. 1184-1193.
- Jelinek 2004 J. Jelinek, Sahara. Histoire de l'art rupestre libyen, Grenoble 2004.
- Kuper 2013 R. Kuper (ed.), Wadi Sura The Cave of Beasts. A Rock Art Site in the Gilf Kebir (SW Egypt), Köln 2013.
- Le Quellec 1998 J.-L. Le Quellec, Art rupestre et préhistoire du Sahara. Le Messak libyen, Paris 1998.
- Le Quellec 2013 J.-L. Le Quellec, Périodisation et chronologie des images rupestres du Sahara central, in Préhistoires méditerranéennes, 4, 2013, pp. 1-47.
- Lutz, Lutz 1995 R. Lutz, G. Lutz, The Secret of the Desert. The Rock Art of Messak Settafet and Messak Mellet, Libya, Innsbruck 1995.
- Mattingly 2003 D.J. Mattingly (ed.), *The Archaeology of Fazzan*, I. *Synthesis*, London 2003.

- Mattingly 2007 D.J. Mattingly (ed.), The Archaeology of Fazzan, II. Site Gazetteer, Pottery and Other Survey Finds, London 2007.
- Mercier et al. 2012 N. Mercier, J.-L. Le Quellec, M. Hachid, S. Agsous, M. Grenet, OSL Dating of Quaternary Deposits Associated with the Parietal Art of the Tassili-n-Ajjer Plateau (Central Sahara), in Quaternary Geochronology, 10, 2012, pp. 367-373.
- Mori 1965 F. Mori, *Tadrart Acacus. Arte rupestre e culture del Sahara preistorico*, Torino 1965.
- Mori 1998 F. Mori, *The Great Civilisations of the Ancient Sahara*. *Neolithisation and the Earliest Evidence of Anthropomorphic Religions*, Roma 1998.
- RIEMER, KRÖPELIN, ZBORAY 2017 H. RIEMER, S. KRÖPELIN, A. ZBORAY, Climate, Styles and Archaeology: an Integral Approach towards an Absolute Chronology of the Rock Art in the Libyan Desert (Eastern Sahara), in Antiquity, 91, 355, 2017, pp. 7-23.
- SMITH 1993 A.B. SMITH, New Approaches to Saharan Rock Art, in G. Calegari (a cura di), Arte e l'ambiente del Sahara preistorico. Dati e interpretazioni, Milano 1993, pp. 466-478.
- SMITH 2013 B.J. SMITH, Rock Art Research in Africa, in P.J. LANE, P.J. MITCHELL (eds), The Oxford Handbook of African Archaeology, Oxford 2013, pp. 145-162.

- Striedter 1983 K.H. Striedter, Felsbilder Nordafrikas und der Sahara. Ein Verfahren zu ihrer systematischen Erfassung und Auswertung, Wiesbaden 1983.
- Van Albada, Van Albada 2000 A. Van Albada, A.M. Van Albada, *La montagne des hommes-chiens. Art rupestre du Messak libyen*, Paris 2000.
- Zampetti 2008 D. Zampetti, Le nuove ricerche sull'arte rupestre dell'Acacus: il senso del paesaggio, il senso della figura, in Di Lernia, Zampetti 2008, pp. 339-349.

Photo Credits: Fig. 1, https://whc.unesco.org/en/list, image processing by the Author; Fig. 2, image processing by the Author; Fig. 3, © The Archaeological Mission in the Sahara, Sapienza - Università di Roma, image processing by the Author; Fig. 4, © ASArt-DATA Project, image processing by the Author.

Marina Gallinaro, Marie Skłodowska-Curie Researcher - Dipartimento di Scienze dell'Antichità - Sapienza - Università di Roma, p.le Aldo Moro 5, 00185 Roma, Italy;

Cotsen Institute of Archaeology – UCLA (University of California Los Angeles), 308 Charles E. Young Drive North, A210 Fowler Building/Box 951510, Los Angeles, CA, 90095-1510, USA, marina.gallinaro@uniroma1.it